
#### HERITAGE AND CULTURE CENTRE

LOCATION - LAZAROPOLE ELEVATION- 1293 M SITE AREA - 714.5 sq m.

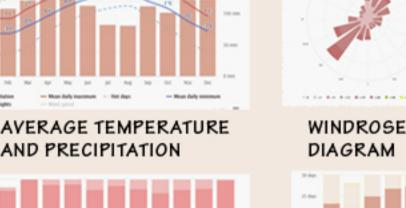


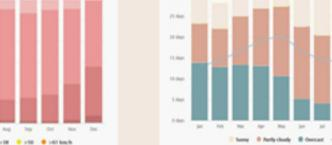




# CLIMATIC ANALYSIS -

WIND SPEED





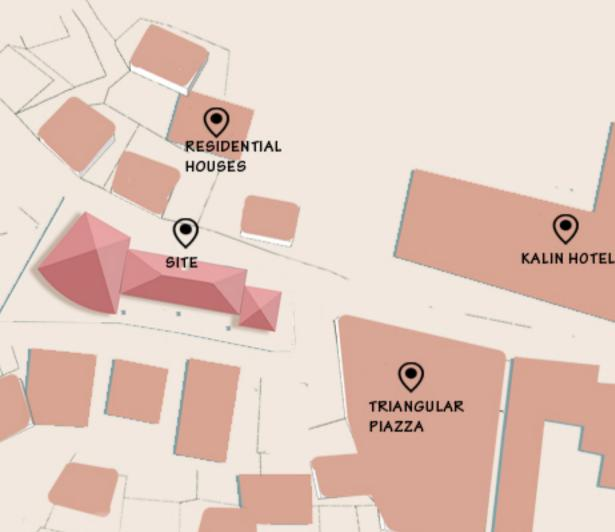
CLOUDY, SUNNY AND PRECIPITATION DAYS

PRESERVING HERITAGE CREATING WORKSHOPS AS LEARNING SPACES LEARNING AND GAINING "TOGETHER"

INTRODUCTION-The Lazaropole is situated on a plateau at Mount Bistara at 1350 m altitude.There are about 400 houses in the village at present.

AIM -The fact that was

The fact that was kept in mind while giving the homage to togetherness was to increase interaction between tourists and the locals through culture.









## SITE PLAN

2120/e

FREEDOM OF CIRCULATION VERNACULAR MATERIALS CONNECTIVITY WITH THE SOURROUNDINGS

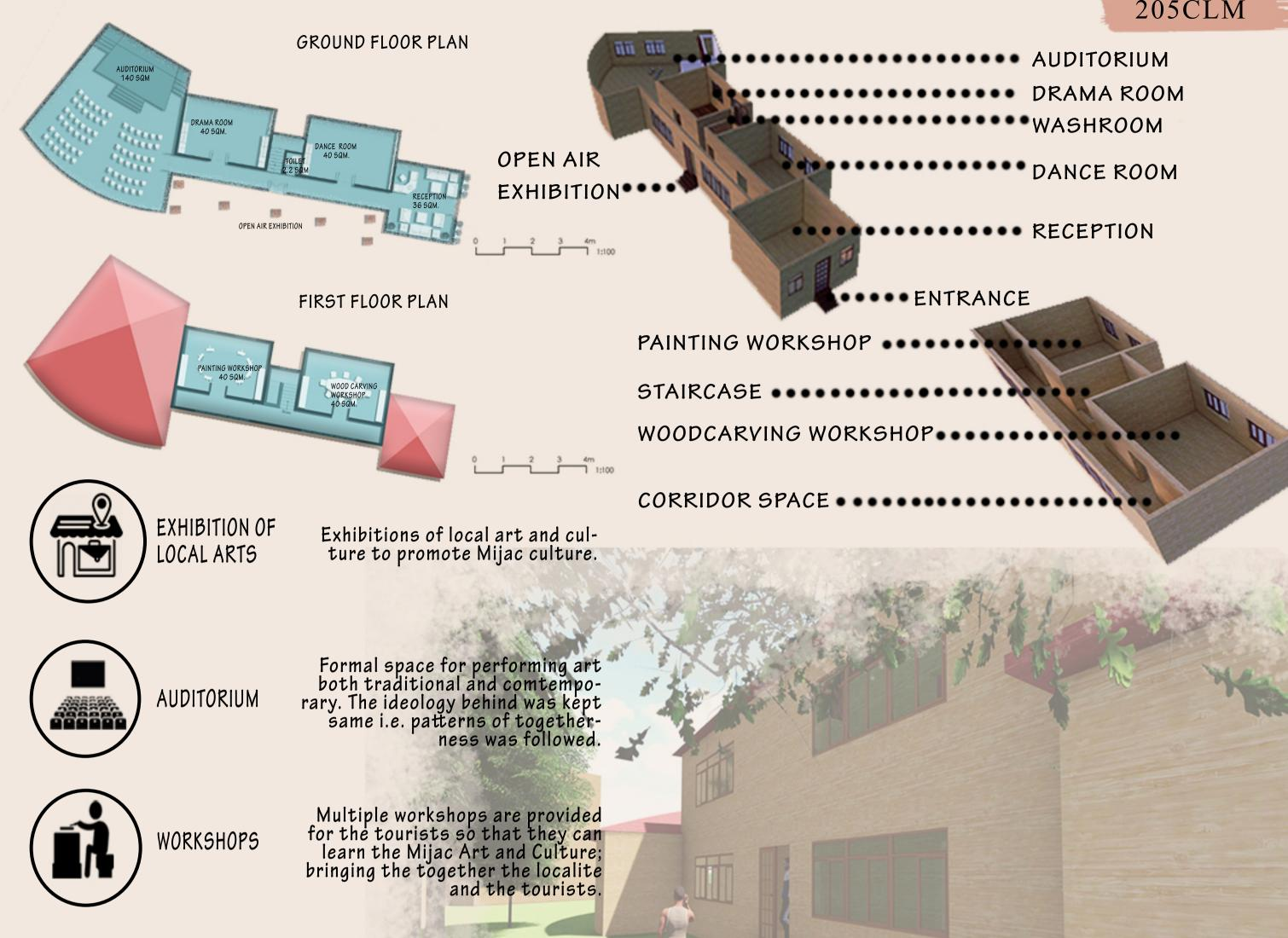
## PROPOSAL -

The famous Slavic tribe Mijaci had an inspiring story of not only on how the church was built but also for its culture of togetherness.

Hence walking on the same path, a heritage and culture centre has been proposed on the site keeping in mind that culture and tradition will bring together the locals even in this pandemic situation, where they can learn the Mijacik culture and practises once again.

### SECTION AA'







Rehersal rooms or the practice REHERSAL ROOMS rooms are meant for the artists who are coming here to perform; localities or the performers from outside.



ADMINISTRATION

Administration facilities like reception, waiting areas, curators's space, etc.

The vilage belongs to the famous Slavic tribe Mijaci; who are known for their wood carving skills.Hence the idea developed of bringing their skills and tradition together and taking the act of togetherness to a new level: to share and impart knowledge and skills.

For giving homage to togethernes, the cultural centre was designed. Such centre promotes not only interaction of the local people with the outside world but also gives them a platform where they can showcase their skills.

ono e